

Applicant:

BHP Coal Pty Ltd and Others

Central Queensland Coal Associates Joint Venture Participants

Thursday, 9 December 2009

The Mining Registrar
Department of Employment, Economic Development and Innovation (**DEEDI**)
Queensland Mines and Energy
Government Building
99 Hospital Road or
PO Box 245 **EMERALD QLD 4720** 

Attention: Mr Ken Goodwin, A/Mining Registrar, Emerald Mining District

Dear Mr Goodwin,

# **MINING LEASE APPLICATION - (RED HILL)**

Pursuant to section 722E (<u>"Application for a mining lease"</u>) of the *Mineral Resources Act, 1989*, **BHP Coal Pty Ltd** (principal applicant) and Others (Central Queensland Coal Associates Joint Venture Participants), hereby apply for a Mining Lease with part Surface Rights. The area covers EPC 554 and part of MDL 307 and MDL 358.

The area applied for will be known as the 'Red Hill' project and is located approximately 30km NNW of the township of Moranbah.

The application area covers in part the following parcel of land:

| Lot No | Plan No  | Tenure Type                          | Owner / property name / feature  | Area affected<br>(ha areas<br>approx) |
|--------|----------|--------------------------------------|--|---------------------------------------|
| 3      | GV54     | Freehold                             | Williams, A.G.H. ("Riverside Station")   | 397                                   |
| 3      | SP199176 | Freehold                             | Shaw, G.C. ("Burton Downs Station")  | 831                                   |
| 4^     | SP174465 | TL 0/212095                          | Williams, A.G.H. ("Riverside Station")   | 135                                   |
| 4      | SP199176 | Freehold                             | Peabody Energy Australia Coal Pty Limited & Mitterb Pty Limited                | 2,861                                 |
| 8      | RP903902 | Freehold                             | Shaw, G.C. ("Red Hill Station")  | 304                                   |
| 13     | RP852571 | Freehold                             | RAG Australia Coal Pty Limited & Thiess NG<br>Pty Limited ("Red Hill Station") | 41                                    |
| 17^    | SP156189 | Freehold                             | Williams, A.G.H. ("Riverside Station")   | 3,176                                 |
| 18^    | SP208194 | Pastoral<br>Holding –<br>PH 0/221638 | Williams, A.G.H. ("Broadmeadow station")                                       | 1,219                                 |
| -      | -        | Feature                              | Isaac River  | 8                                     |
|        | 1 -      | Red Hill Road                        | Isaac Regional Council   | 123                                   |
|        |          | Various Roads                        | Isaac Regional Council   | 50                                    |



| - 4 | <br>Various | - 4 - 44 | 0 |
|-----|-------------|----------|---|
|     | Easements   |          |   |

The area applied for also abuts the eastern boundary of Mining Lease Application No. 1763, a *Central Queensland Coal Associates Agreement Act, 1968*, granted mining lease which is held by the applicants and down-dip of the Broadmeadow underground mine.

The total area of the Mining Lease is 8,841.9ha and Surface Area required is 4,726.6ha.

Also included with the Mining Lease application is a duly completed Coal Seam Gas Later Development Plan (Goonyella Riverside - Broadmeadow Mine amended copy) and an Application for Amendment of Environmental Authority (Mining Activities) as required under s.240 of the *Environmental Protection Act*, 1994.

A BHP Coal Pty Ltd drawn cheque to the sum of \$860 is enclosed, being the Mining Lease application fee of \$149.40, Amended Initial Development Plan fee of \$460.60 and the Environmental Authority fee of \$250.00.

Yours sincerely

Robert HODGE Senior Tenement Officer p. 07 3226 0444

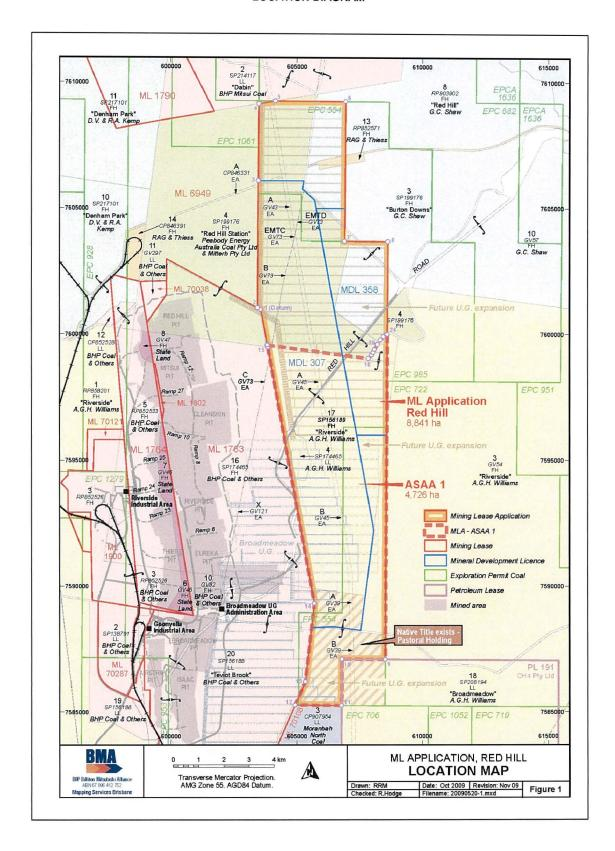
f. 07 3229 2575

robert.j.hodge@bmacoal.com



# MINING LEASE AND SURFACE AREA APPLICATION "RED HILL"

#### **LOCATION DIAGRAM**







BHP COAL PTY LTD A.C.N 010 595 721 55 Grenfell St, Adelaide, Australia, 5000 Phone: 1800 247 772 or + 61 8 8112 5000

Date:

Vendor:

28.10.2009

4000612 3050388699

DEPARTMENT OF MINES AND ENERGY

Payment Document:

# Payment is made on behalf of BM Alliance Coal Operations Pty Ltd

| Our Ref Your                        | Ref. | Date       | Inv. Amount | Deductions | Net Amount |
|-------------------------------------|------|------------|-------------|------------|------------|
| 3150036502 2110<br>NL/EA Appin - Re |      | 21.10.2009 | 860.00      | 0.00       | 860.00     |
| Sum total                           |      |            |             | 0.00       | 860.00     |

Detach before banking: 109458



# Australia and New Zealand Banking Group Limited 324 Queen Street Brisbane QLD 014-002

28.10.2009

Date

|                              | Tens of<br>Millions | Millions | Hundreds of Thousands | Tens of<br>Thousands | Thousands | Hundreds | Tens   | Units   | Cents |
|------------------------------|---------------------|----------|-----------------------|----------------------|-----------|----------|--------|---------|-------|
| Pay the<br>Sum of<br>Dollars | *ZERO *             | *ZERO *  | *ZERO *               | *ZERO *              | *ZERO *   | *EIGHT*  | *SIX * | *ZERO * | 00    |

For and on behalf of BHP Coal Pty Ltd ACN 008 519 319 ABN Disbursement Account

To the order of

NOT NEGOTIABLE A/C PAYEE ONLY

DEPARTMENT OF MINES AND ENERGY PO Box 15216 CITY EAST QLD QLD 4002 AUSTRALIA AUD \$ \*\*\*\*\*\*860.00\*

Al- Allade -

#### **ATTACHMENT**

## **APPOINTMENT OF AGENT**

We the undersigned officers for BM Alliance Coal Operations Pty Ltd ("BMA"), under Power of Attorney No. 707957220, hereby appoint Mr Dennis McCowan, Land and Access Manager for BMA as agent on behalf of the company for the purpose of lodging mining tenure applications within the Emerald Mining Registrar.

**BM ALLIANCE COAL OPERATIONS PTY LTD** as manager and agent on behalf of the Central Queensland Coal Associates Joint Venture participants, with authority to bind each of the participants in proportion to their respective participating interest in the Joint Venture.

SIGNED by BM ALLIANCE COAL OPERATIONS PTY LTD (ABN 67 096 412 752) as the duly constituted attorney of BHP Coal Pty Ltd (ABN 83 010 595 721), Umal Consolidated Pty Ltd (ABN 29 000 767 386), BHP Queensland Coal Investments Pty Ltd (ABN 56 098 876 825), Mitsubishi Development Pty Ltd (ABN 17 009 779 873), QCT Investment Pty Ltd (ABN 45 010 487 831), QCT Mining Pty Ltd (ABN 47 010 487 840) and QCT Resources Pty Limited (ABN 74 010 808 705) under registered power of attorney no. 707957220. BM Alliance Coal Operations Pty Ltd declares that it has not received any notice of revocation of its power of attorney.

SIGNED by BM ALLIANCE COAL )
OPERATIONS PTY LTD in accordance with )
section 127(1) of the Corporations Act 2001 )
(Cwth) by authority of its directors:

Director

Name: Gideon J. OBERHOLZER

Director / Secretary
Name: Jill M. BUCKLE

Dated in Brisbane this

day of

lecenter, 2009



#### **ATTACHMENT**

## APPOINTMENT OF AGENT

We the undersigned officers for BM Alliance Coal Operations Pty Ltd ("BMA"), under Power of Attorney No. 707957220, hereby appoint Mr Paul Shaw, Chief Surveyor for Peak Downs Mine (BMA) as agent on behalf of the company for the purpose of lodging mining tenure applications within the Emerald Mining Registrar.

**BM ALLIANCE COAL OPERATIONS PTY LTD** as manager and agent on behalf of the Central Queensland Coal Associates Joint Venture participants, with authority to bind each of the participants in proportion to their respective participating interest in the Joint Venture.

SIGNED by BM ALLIANCE COAL OPERATIONS PTY LTD (ABN 67 096 412 752) as the duly constituted attorney of BHP Coal Pty Ltd (ABN 83 010 595 721), Umal Consolidated Pty Ltd (ABN 29 000 767 386), BHP Queensland Coal Investments Pty Ltd (ABN 56 098 876 825), Mitsubishi Development Pty Ltd (ABN 17 009 779 873), QCT Investment Pty Ltd (ABN 45 010 487 831), QCT Mining Pty Ltd (ABN 47 010 487 840) and QCT Resources Pty Limited (ABN 74 010 808 705) under registered power of attorney no. 707957220. BM Alliance Coal Operations Pty Ltd declares that it has not received any notice of revocation of its power of attorney.

SIGNED by BM ALLIANCE COAL )
OPERATIONS PTY LTD in accordance with )
section 127(1) of the Corporations Act 2001 )
(Cwth) by authority of its directors:

Director

Name: Gideon J. OBERHOLZER

Director / Secretary
Name: Jill M. BUCKLE

Dated in Brisbane this

dav of

luember 21





Applicant:

BHP Coal Pty Ltd and Others

Central Queensland Coal Associates Joint Venture Participants

November 2009

The Mining Registrar
Department of Employment, Economic Development and Innovation (**DEEDI**)
Queensland Mines and Energy
Government Building
99 Hospital Road or
PO Box 245 **EMERALD QLD 4720** 

Dear Sir

## WRITTEN CONSENT OF THE LANDOWNER FOR ENTERING LAND FOR PEGGING PURPOSES

I / We the undersigned hereby give consent to **BHP Coal Pty Ltd** as the principal applicant for the Central Queensland Coal Associates Joint Venture participants, being;

- Umal Consolidated Pty Ltd;
- BHP Queensland Coal Investments Pty Ltd;
- Mitsubishi Development Pty Ltd;
- QCT Investment Pty Ltd;
- QCT Mining Pty Ltd; and
- QCT Resources Pty Limited

to enter onto the described land under approved Prospecting Permit (No. 73439) for the purpose of pegging and as described under section 19(2) – ("Consent required to enter certain land") of the Mineral Resources Act 1989.

The mining lease area is approximately 9,159ha covering EPC 554, MDL 307 & 358 which are held by the applicants – see attached diagram.

| Lot No | Plan No  | Tenure / Name      | Title Reference |
|--------|----------|--------------------|-----------------|
| 2      | SP214117 | Freehold – "Dabin" | 17668026        |

| SIGNED by BHP MITSUI COAL PTY LTD in accordance with section 127(1) of the Corporations Act 2001 (Cwth) by authority of its directors: | Director Name: Gideon J. OBERHOLZER           |
|--|---|
| Please turn page for additional details  | ) Director / Secretary ) Name: Jill M. BUCKLE |

BM Alliance Coal Operations Pty Ltd is a jointly-owned entity of BHP Billiton Limited and Mitsubishi Development Pty Ltd

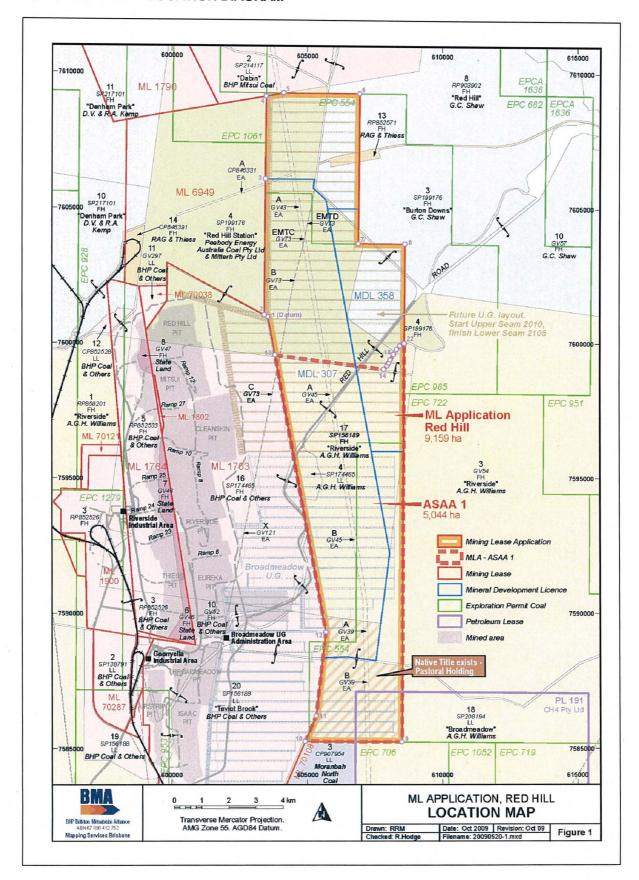


| Applicant:  BHP Coal Pty Ltd and Others  Central Queensland Coal Associates Joint Venture Participants   |   |                           |  |  |  |  |  |
|--|---|---------------------------|--|--|--|--|--|
| November 2009  |   |                           |  |  |  |  |  |
| The Mining Registrar Department of Employment, Economic Development and Innovation ( <b>DEEDI</b> ) Queensland Mines and Energy Government Building 99 Hospital Road or PO Box 245 <b>EMERALD QLD 4720</b>                             |   |                           |  |  |  |  |  |
| Dear Sir,  | *   |                           |  |  |  |  |  |
| WRITTEN CONSENT OF THE LANDOWNER FO  | OR ENTERING LAND FOR F  | EGGING PURPOSES           |  |  |  |  |  |
| I / We the undersigned hereby give consent to E<br>Central Queensland Coal Associates Joint Ventur   |   | incipal applicant for the |  |  |  |  |  |
| <ul> <li>Umal Consolidated Pty Ltd;</li> <li>BHP Queensland Coal Investme</li> <li>Mitsubishi Development Pty Ltd;</li> <li>QCT Investment Pty Ltd;</li> <li>QCT Mining Pty Ltd; and</li> <li>QCT Resources Pty Limited</li> </ul>     | <ul> <li>BHP Queensland Coal Investments Pty Ltd;</li> <li>Mitsubishi Development Pty Ltd;</li> <li>QCT Investment Pty Ltd;</li> <li>QCT Mining Pty Ltd; and</li> </ul> |                           |  |  |  |  |  |
| to enter onto the described land under approved Prospecting Permit (No. 73439) for the purpose of pegging and as described under section 19(2) – ("Consent required to enter certain land") of the <i>Mineral Resources Act 1989</i> . |   |                           |  |  |  |  |  |
| The mining lease area is approximately 9,159ha covering EPC 554, MDL 307 & 358 which are held by the applicants – see attached diagram.  |   |                           |  |  |  |  |  |
| Lot No Plan No   | Tenure / Name   | Title reference           |  |  |  |  |  |
| 3 SP199176   | Freehold / "Burton Downs"   | 50781962                  |  |  |  |  |  |
| Signed by: G.C. Shaw   | } Geoffe  |                           |  |  |  |  |  |
|  | ) dated <u>23</u> / <u>11</u> /   | 2009                      |  |  |  |  |  |
| Witnessed by:  | } #m 4  | (                         |  |  |  |  |  |

Please turn page for additional details.....



# MLA "RED HILL" - LOCATION DIAGRAM





Applicant: **BHP Coal Pty Ltd and Others**Central Queensland Coal Associates Joint Venture Participants

November 2009

The Mining Registrar
Department of Employment, Economic Development and Innovation (**DEEDI**)
Queensland Mines and Energy
Government Building
99 Hospital Road or
PO Box 245 **EMERALD QLD 4720** 

Dear Sir,

# WRITTEN CONSENT OF THE LANDOWNER FOR ENTERING LAND FOR PEGGING PURPOSES

I / We the undersigned hereby give consent to **BHP Coal Pty Ltd** as the principal applicant for the Central Queensland Coal Associates Joint Venture participants, being;

- Umal Consolidated Pty Ltd;
- BHP Queensland Coal Investments Pty Ltd;
- Mitsubishi Development Pty Ltd;
- QCT Investment Pty Ltd;
- · QCT Mining Pty Ltd; and
- QCT Resources Pty Limited

to enter onto the described land under an approved Prospecting Permit (No. 73439) for the purpose of pegging and as described under Part 18A (s.722...) of the *Mineral Resources Act 1989*.

The mining lease area is approximately 9,159ha covering EPC 554, MDL 307 & 358 which are held by the applicants – see attached diagram.

| Lot No | Plan No  | Tenure           | Name          |
|--------|----------|------------------|---------------|
| 3      | GV54     | Freehold         | "Riverside"   |
| 17     | SP156189 | Freehold         | "Riverside"   |
| 18     | SP208194 | Pastoral Holding | "Broadmeadow" |

Signed by A.G.H. Williams

) defel 12 / 1/ / 2009

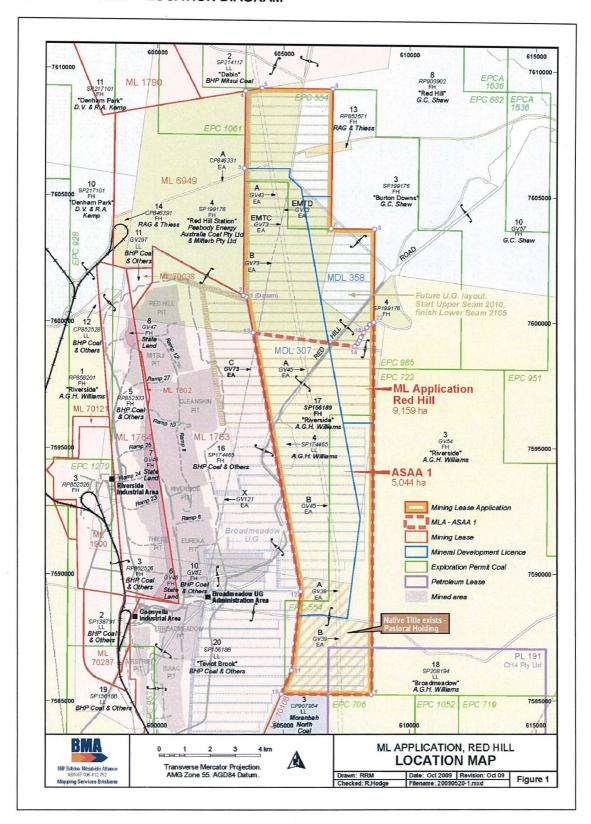
Please turn page for additional details.....



Witnessed by:

} 28m L\_

# MLAs "RED HILL" - LOCATION DIAGRAM





EP/MDL No:

(OFFICE USE ONLY)

Queensland Mines and Energy Department of Employment, Economic Development and Innovation www.dme.qid.gov.au ABN 24 830 236 406

# NOTICE OF INTENTION OF ENTRY ON OCCUPIED LAND

Section 163, 164, 211, 212

Mineral Resources Act 1989

Form Number MRA-12 Version Number 2

GUIDE FOR APPLICANTS

Sections 163, 164, 211 and 212 of the Mineral Resources Act 1989 require the holder of an exploration permit or a mineral development licence to give owners of land written notice of entry before entry is made under the permit or licence.

This notice must be served at least five business days (or such shorter period as is acceptable to the owner of the land and endorsed hereon) before entry is made for <u>initial</u> entry.

This notice must be served at least five business days and not greater than 15 business days (or such shorter period as is acceptable to the owner of the land and endorsed hereon) before entry is made for <u>renewing</u> entry.

A copy of the notice MUST be given to the relevant Mining Registrar.

If insufficient space relating to any questions – please attach a separate page.

#### Question 1.1

Specify the name of the land owner.

#### Question 1.2

Specify the address of the land owner.

### Question 2.1

Specify the full name of each holder and a contact phone number.

# Question 2.2 and 2.3

Enter details of tenure requiring this notice of entry.

#### Question 2.4

Enter expiry date.

| If form  | If form is to be completed by hand please print clearly in ink and use block letters.              |         |              |          |                 |           |         |  |
|--|--|---------|--------------|----------|-----------------|-----------|---------|--|
| 1.   | 1. TO THE OWNER OF THE LAND  |         |              |          |                 |           |         |  |
| Nam  | Name of Owner of the Land  1.1 Peabody Energy Australia Pty Limited and Mitterb Pty Limited        |         |              |          |                 |           |         |  |
| Addr   | Address  1.2 Goonyella North Mine via  MORANBAH QLD 4744 or  GPO Box 164  Brisbane Queensland 4001 |         |              |          |                 |           |         |  |
| Nam  | e of O   | wner d  | of the Land  | 1.1      |                 |           |         |  |
| Addr   | Address 1.2  |         |              |          |                 |           |         |  |
| 2.   | I/WE   |         |              |          |                 |           |         |  |
| 2.1  |  |         |              |          | Name(s)         |           |         |  |
| ВНР  | Coal I   | Pty Ltd | d and Others | s - C.Q. | C.A. Joint Vent | ure parti | cipants |  |
| GPO  | Box 1  | 389     |              |          |                 |           |         |  |
| BRIS   | BRISBANE QLD 4001  |         |              |          |                 |           |         |  |
| bein   | being the registered holder(s) of  |         |              |          |                 |           |         |  |
|  | Tick Number  |         |              |          |                 |           |         |  |
| 2.2  | Exploration Permit   |         |              | Mineral  | Coal            | 554       |         |  |
| 2.3  | Mineral Development Licence 307 & 358  |         |              |          |                 |           |         |  |
| give notice of my/our intention to enter upon and undertake exploration on |  |         |              |          |                 |           |         |  |

renew my/our notice of entry which expires on

2.4

on

The completed original of this notice and any attachments must be submitted to the landowner.

#### Question 2.5

Enter property details. (eg. Lot 5 on RP125251)

#### Question 2.6

Enter the date the period will commence from.

#### Question 2.7

Enter the date the period will expire on.

# **Question 3.1**

Provide details of specific activities to be conducted (e.g. drilling, trenching, costeaning, etc.), the equipment to be used (e.g. hand auger, vehiclemounted drill, excavator, etc.), and where the activities will occur (e.g. NW corner).

#### Question 3.2

Enter timeframe required to undertake your proposed activities.

#### Question 3.3 to 3.6

Enter name and contact details for a local contact.

#### your land described as

2.5 Lot 4 on SP 199176 freehold land known as "Red Hill Station"

for the period commencing from

2.6 1 / 12 / 2009 and expiring

on 2.7 28 / 2 / 2010

## 3. PROPOSED ACTIVITIES

Description of proposed activities.

..."to enter onto the described land (Lot 4 on SP199176) for the purpose of pegging (placing posts) for a mining lease application over areas covered by EPC 554, MDL 307 & MDL 358"

When will proposed activities be carried out?

Week commencing 1 December 2009 or before if consent is given by Peabody/Mitterb

Name of Local Contact

Denny McCowan (Land Access Manager)
0417 792 135 or Denny.McCowan@bmacoal.com

Address

3.4 C/- Mackay Supply
MACKAY QLD 4740

| 3 | 3.5 | Phone Number | ( 07 | 7) | 4969 3158 |
|---|-----|--------------|------|----|-----------|
| 3 | 3.6 | Fax Number   | (    | )  |           |

## **Question 4.1**

Enter the name of the place where the application was signed, the day of the month, the month and the year when the form is signed.

#### Question 4.2

Insert full name and title of holder(s).

# Question 4.3

Signature of holder(s).

# 4. SIGNATURE OF HOLDER(S)

| 4.1 | Signed at Moranbah this 20 <sup>th</sup> day of November |     | , 2009 |
|-----|--|-----|--------|
| 4.2 | Doug Dunn  | 4.3 | 4      |
| L   | Manager Geological Services                              | l-  |        |
| 4.2 |  | 4.3 |        |
|     |  |     |        |

| GUIDE         | FOR   |
|---------------|-------|
| <b>APPLIC</b> | CANTS |

Question 5.1

Question 6.1

The Mineral Resources Act 1989 requires at least five business days notice prior to entry. This notice of entry is valid for a period of three months and there is a further requirement to seek your consent for

If you as the landholder accept a shorter timeframe and/or accept an extension to the notification period,

periods greater than this.

note your details here

Question 6.2 and 6.4

Tick the appropriate box and enter the appropriate fields – For Question 6.3, note the accepted shorter timeframe. For Question 6.5 and 6.6, note the accepted longer expiry period.

compliance.

LANDOWNER TO COMPLETE

Tick the appropriate boxes to indicate

|      | - <sub>1</sub>   |   |                         |                                     |               |                |              |
|------|------------------|---|-------------------------|-------------------------------------|---------------|----------------|--------------|
| 4.2  |                  |   |                         |                                     | 4.3           |                | -            |
|      |                  |   |                         |                                     |               |                |              |
| 4.2  |                  |   |                         |                                     | 4.3           |                | •            |
|      |                  |   |                         |                                     |               |                |              |
|      |                  | Full name and tit                         | tle of Hold             | er(s)                               | -             | Signa          | ature        |
| 5.   | ACCC             | MPANIMENT                                 | ΓS                      |                                     |               |                |              |
|      | following        | must accompany                            | this form               | :                                   |               |                |              |
| 5.1  |                  |   |                         |                                     |               |                | Tick         |
|      | • Copi           | es of the Code of                         | Conduct                 | or Practice                         |               |                | $\boxtimes$  |
|      | • Any :<br>envir | statement previou<br>conmental protection | sly given<br>on and lar | to the Ministe<br>nd rehabilitation | r about<br>on |                |              |
| 6.   |                  | OWNER ENDO                                | RSEME                   | ENTS                                |               |                |              |
| We   | ;<br>T           |   |                         |                                     |               |                |              |
| 6.1  |                  |   |                         |                                     |               |                |              |
|      |                  |   |                         |                                     |               |                |              |
|      |                  |   |                         |                                     |               |                |              |
|      |                  |   |                         |                                     |               |                |              |
|      |                  |   |                         |                                     |               |                |              |
| bein | g the ow         | ner(s) of the descr                       | ribed land              | upon which e                        | entry is      | sought, herel  | ру           |
|      | <u></u>          |   |                         |                                     |               |                |              |
| Γ    | Tick             |   |                         |                                     |               |                |              |
| 6.2  |                  | accept a shorter                          | period of               | 6.3                                 |               | business d     | ays for this |
| 5.2  |                  | Notice of Intentic                        | on of Entry             | to be served                        | l upon i      | me/us;         |              |
|      |                  | consent to a long                         | ger period              | than the thre                       | e mont        | h expiry limit | prescribed,  |
| 6.4  |                  | such period bein                          | g from                  | 6.5                                 | /             | 1              | and          |
|      |                  | expiring on                               | 6.6                     | 1 1                                 |               |                | J            |
| 7.   | SIGNA            | TURE OF LAN                               | ND OWN                  | IER(S)                              |               |                |              |
|      |                  |   |                         |                                     |               |                |              |

7.3

### **Question 7.1**

Enter the name of the place where the application was signed, the day of the month, the month and the year when the form is signed.

7.2

#### Question 7.2

insert full name and title of Land Owner(s).

#### Question 7.3

Signature of Land Owner(s).

# MINING REGISTRAR TO COMPLETE

#### Questions 8 and 9

If the holder satisfies the Mining Registrar it is impracticable to give either the owner or occupier notice of the intended entry, the Mining Registrar may dispense with the need to give notice.

However, the Mining Registrar may require the holder to take action to publicise the proposed entry (e.g. publishing an advertisement in a newspaper or other publication).

#### Question 8.1

Insert the Mining Registrar's full name.

#### **Question 8.2**

Enter the name of the Mining District

#### Question 9.1 and 9.2

Specify what type of action was taken to publicise proposed entry.

### Question 10.1 to 10.3

Enter the name of the place where the application was signed, the day of the month, the month and the year when the form is signed.

#### Question 10.4

Insert full name of Mining Registrar.

#### Question 10.5

Signature of Mining Registrar.

| 7.2 |                                      | 7.3 |           |
|-----|--------------------------------------|-----|-----------|
|     |                                      |     |           |
| 7.2 |                                      | 7.3 |           |
|     |                                      |     |           |
| 7.2 |                                      | 7.3 |           |
|     |                                      |     |           |
|     | Full name and title of Land Owner(s) |     | Signature |

# 8. MINING REGISTRAR ENDORSEMENT

| İ   | 8.1 | , Mining Registrar fo |
|-----|-----|-----------------------|
| the | 8.2 | Mining District being |

satisfied that it is impracticable to serve on the owner of the land described herein this Notice of Intention of Entry, hereby certify that the obligation to so serve such notice to be dispensed with.

#### 9. ACTION TAKEN TO PUBLICISE PROPOSED ENTRY

|     | · · · · · · · · · · · · · · · · · · · |           | Tick  |              |
|-----|---------------------------------------|-----------|-------|--------------|
| 9.1 | Advertised in                         | Newspaper | Other | Not Required |
| 9.2 | Specify:                              |           |       |              |
|     |                                       | 1         |       |              |
|     |                                       |           |       |              |
|     |                                       |           |       |              |

### 10. SIGNATURE OF MINING REGISTRAR

| Dated at | 10.1 |        |      |      |  |      |  |
|----------|------|--------|------|------|--|------|--|
| 10.2     |      | day of | 10.3 |      |  | , 20 |  |
| 10.4     |      | <br>   |      | 10.5 |  |      |  |

Full name of Mining Registrar

Signature of Mining Registrar

#### Disclaime

The information provided on this form is used to assess the suitability or your application and maioten the public searchar lengther under the *Mineral Resources Act 1989* (the Act.). This information is authorised by sections 163, 164, 211, 217, and 387 of the Act. Some or 21 of this information may be provided to the Department of Environment and Resource Management for the issuing of an orivinorimental authority, or through attragements with other government agencies authorised to make register searches, extracts or copies under section 387B of the Act. Your personal information will not otherwise by disclosed to any other third party without your consent in these authorised or required by law or for the purposes of information Standard 42.



|                           | ÷ |
|---------------------------|---|
|                           | : |
|                           | : |
|                           | ٠ |
|                           |   |
|                           | : |
|                           | ٠ |
|                           | : |
|                           | : |
|                           | : |
|                           | ٠ |
|                           | ÷ |
|                           | : |
|                           |   |
| ARN (DME): 07 147 069 024 |   |
|                           |   |

N (DME): 97 147 068 931

ABN (EPA): 87 221 158 786

# Common application details -Mining tenement and environmental authority

# Important information for applicants

This form asks for common applicant details for the application for a mining tenement (Mineral Resources Act 1989) and application for environmental authority [Chapter 5, Environmental Protection Act 1994 (EP Act)].

Details entered here will be considered as part of your application for the mining tenement and the environmental authority.

Please note: Information entered here would generally be available, upon request for public viewing and copying. However, you may apply for exemption from disclosing information contained in a document submitted, or proposed to be submitted with this application (pursuant to section 564 of the EP Act) by an Application for Disclosure Exemption form.

# Guide

Where there is more than one applicant, please nominate one of the applicants to act on your behalf. The principal applicant can be a person, or registered entity, nominated by all applicants, upon whom any correspondence or notice is to be served. The company name must be a legal entity (it must not be a business trading name).

<sup>1</sup>To appoint a principal applicant (under the **Environmental Protection Act** 1994) complete an Appointment or Cancellation of Appointment of Principal Applicant form.

The registered business address provided for the principal applicant should be the head office location, or residence, of the principal applicant, for the purpose of

Where there is more than one applicant, this form is to be signed by the person authorised to sign on behalf of all applicants (ie. the principal applicant). Where the applicant or principal applicant is a company, this form is to be signed by an authorised person for that company

| 1 | Name    | of | principa | l ap | plican <sup>.</sup> |
|---|---------|----|----------|------|---------------------|
| • | 1141110 | •  | Pillopa  | . up | piicaii             |

BHP COAL PTY LTD (ABN 83 010 595 721)

### 2 Contact details for principal applicant

Registered business address

'Riparian Plaza'

Level 23

71 Eagle Street

BRISBANE QLD 4000

Postal address (where different)

**GPO Box 1389** 

**BRISBANE QLD 4001** 

Telephone

(07) 3226 0754

(07) 3229 2575

Peter.A.Roe@bmacoal.com

# 3 Responsible person for principal applicant

Name

Peter A. Roe

Position (ie CEO, Director, Manager etc)

Manager Environment

#### 4 Principal applicant's signature

Peter A. Roe

Manager Environment

Printed name

Position (eg Owner, CEO, Partner, Manager etc)

ator a. Vlose

| FOR OFFICE USE ONLY |                           |                        |              |
|---------------------|---------------------------|------------------------|--------------|
| Received at         | Fee lodged / Account Code | Entered on register by | EPA District |
|                     | \$                        | (initials)             |              |
| time am/pm          | Receipt No.               | on (date)              | Project No.  |
| date / /            |                           | / /                    |              |
| by (initials)       | DME District              | Tenement No.           | EA No.       |

www.dme.qld.gov.au ABN 98 628 485 885

ML No.

(Office Use Only)

# **APPLICATION FOR MINING LEASE**

### Section 245

### Mineral Resources Act 1989

Form Number MRA-15 Version Number 6

| OFFICIAL<br>ML No. | USE ONLY  |
|--------------------|---|
|                    | RT A  |
| Received AT        | Received BY   |
| DATE               | TIME  |
| 1 1                | AM<br>: PM  |
| PAI                | RT B  |
| application for    | ordance with<br>f the <i>Mineral</i><br>Regulation<br>strar |
| DATE /             | 1   |
| FEE Paid           | RECEIPT no.   |
| PA                 | RT C  |
| ENTERED on re      | egister by  |
| (SIGNATURE)        |   |
| DATE /             | I   |

# GUIDE FOR APPLICANTS

Before making an application you are required to mark out the land proposed for the mining lease. For the manner of marking out, refer to sections 240 and 241 of the *Mineral Resources Act 1989*.

### Question 1.1

Specify company name or surname of applicant.

### Question 1.2

Specify given name(s) of applicant.

# Question 1.3

If a company, what is the Australian Company Number (ACN)?

The completed original plus two copies of this application and any attachments must be submitted with the prescribed fee at the Office of the Mining Registrar for the mining district in which the land is situated.

The document submitted must first be accepted by the Mining Registrar as an application for a mining lease under the provisions of section 81 of the *Mineral Resources Regulation 2003* before registration.

**Note**: A document containing information that is false or misleading may attract a maximum penalty of 200 penalty points.

If form is to be completed by hand please print clearly in ink and use block letters.

# 1. APPLICANT DETAILS

| Company Name/Surname 1.1 BHP COAL PTY LTD                              |             |         |                 |            |     |       |   |
|--|-------------|---------|-----------------|------------|-----|-------|---|
| Given Name(s)  | 1.2         |         |                 |            |     |       |   |
| ACN (if company)   | 1.3         |         |                 |            |     |       |   |
| f Tenant in Common, specify share or interest - Percentage 1.4 40.75 % |             |         |                 |            |     |       |   |
| Company Name/Surname 1.1 OTHERS (REFER ATTACHMENT 'A')                 |             |         |                 |            |     |       |   |
| Given Name(s)  | 1.2         |         |                 |            |     |       |   |
| ACN (if company)   | 1.3         |         |                 |            |     |       |   |
| f Tenant in Commo  | on, specify | / share | e or interest - | Percentage | 1.4 | 59.25 | % |
| Company Name/Su  | urname      | 1.1     |                 |            |     |       |   |
| Given Name(s)  | 1.2         |         |                 |            |     |       |   |
| ACN (if company)   | 1.3         |         |                 |            |     |       |   |
| f Tenant in Commo  | on, specify | / share | e or interest - | Percentage | 1.4 | 0.00  | % |
| Company Name/Surname 1.1   |             |         |                 |            |     |       |   |
| Given Name(s)  | 1.2         |         |                 |            |     |       |   |
| ACN (if company)   | 1.3         |         |                 |            |     |       |   |
| Tenant in Common, specify share or interest - Percentage 1.4 0.00 %    |             |         |                 |            |     |       |   |

### Question 1.4

Specify the percentage of interest to be held by each applicant.

#### Question 1.5

The total interest must equal 100%. If you are entering these details online, right click the '0' and select 'Update Field'.

#### **Question 1.6**

If there are 2 or more applicants, indicate if the interests will be held as Tenants in Common or as Joint Tenants. If interests are not specified, tenancy will be registered as Tenants in Common.

NOTE: Joint Tenants must be of equal interest held.

#### **Question 1.7**

One applicant must be shown as the nominated person, upon whom any notice may be served on behalf of the applicant(s). (Commonly referred to as the 'Principal Holder')

#### Question 1.8

Specify the address of the nominated applicant.

#### **Question 1.9**

Specify the phone number of the nominated applicant.

#### Question 1.10

Specify the fax number of the nominated applicant.

#### Question 1.11

Specify the email address of the nominated applicant.

#### **Question 2**

A mining lease can be applied for if the applicant (or one of the applicants) is the holder of a current pre-requisite tenure.

# **Question 2.1-2.5**

Tick which is the pre-requisite tenure for the mining lease application either a prospecting permit, exploration permit for mineral or coal, mineral development licence or a mining claim or mining lease (being conditionally surrendered) and provide the number and expiry date of the tenure.

A conditional surrender may be for the whole or part of the area in favour of either whole or part of a new application.

#### Question 2.6

Identify whether the land is situated within an exploration permit, geothermal exploration permit or mineral development licence (either granted or an application) that is not held by you.

If so, you must obtain the earlier applicant's or holders written views on your application and lodge those views with the Mining Registrar. (Refer to sections 248 and 249 of the

| <b>T</b> | <b>D</b>  |   |
|----------|-----------|---|
| ıotai    | Percentag | е |

| 1.5 | 100.00 | % |
|-----|--------|---|
|     |        |   |

| Tenancy          | 1.6  | Tenants in Common            |
|------------------|------|------------------------------|
|                  |      |                              |
| Nominated Person | 1.7  | ROBERT HODGE                 |
| Address          | 1.8  | GPO BOX 1389                 |
|                  | L    | BRISBANE QLD 4001            |
|                  |      |                              |
| Phone Number     | 1.9  | 0 (07) 32260444              |
| Fax Number       | 1.10 | 0 (07) 32292333              |
| E-mail           | 1.1  | 1 Robert.J.Hodge@bmacoal.com |

# 2. PRE-REQUISITE TENURE DETAILS

What pre-requisite tenure do you hold over this area?

|     |   | Tick         |      | Number(s) | Expiry Date(s) |  |  |  |     |
|-----|---|--------------|------|-----------|----------------|--|--|--|-----|
| 2.1 | Prospecting Permit                        | $\boxtimes$  |      | 73439     | 1/5/2010       |  |  |  |     |
| 2.2 | Exploration Permit(s)                     | Mineral Coal |      | 554       | 13 / 2 / 2011  |  |  |  |     |
| 2.3 | Mineral Development<br>Licence(s)         | Mineral      | Coal | 307 & 358 | 31 / 7 / 2012  |  |  |  |     |
| 2.4 | Conditionally surrendered<br>Mining Claim |              |      |           | 1 1            |  |  |  |     |
| 2.5 | Conditionally surrendered<br>Mining Lease |              |      |           |                |  |  |  | 1 1 |

Is the land applied for situated within an area of an Exploration Permit for Mineral or Coal, a Geothermal tenure or a Mineral Development Licence, which you are not the holder?

| 2.6 | YES                               | 3.1)    |      |           |                |
|-----|-----------------------------------|---------|------|-----------|----------------|
|     |                                   | Ti      | ck   | Number(s) | Expiry Date(s) |
| 2.7 | Exploration Permit(s)             | Mineral | Coal |           | 1 1            |
| 2.8 | Mineral Development<br>Licence(s) | Mineral | Coal |           | 1 1            |
| 2.9 | Geothermal Exploration<br>Permit  |         |      |           | 1 1            |

## 3. APPLICATION DETAILS

What was the date and time the land was marked out?

| 3.1 | DATE: 14 / 12 / 2009 | 3.2 | TIME: | 11:00 | ⊠ AM<br>□ PM |
|-----|----------------------|-----|-------|-------|--------------|
| L   |                      |     |       |       |              |

Term applied for: 3.3 21 years

#### Question 2.7 to 2.9

If yes, provide number and expiry date of relevant tenure not held by

#### **Question 3**

Before you apply for a mining lease you must mark out the boundary of the land, even if the surface of the land is not going to be included in your application.

Once marked out you have five business days in which to lodge your application.

#### **Question 3.1-3.2**

Specify the date and time the land the subject of the mining lease was marked out.

#### Question 3.3

There is no restriction on the term of a mining lease. However, when you apply for a lease you must justify the term you are seeking. A mining lease cannot be for a term longer than the period for which compensation has been agreed or decided. For example, if you agree to compensation for a five-year period then the lease cannot exceed five years.

#### Question 3.4

Provide detailed reasons for the length of term sought.

#### **Question 3.5 & 3.6**

State the area of land being applied for. There are no restrictions on the area and shape of the land, which can be granted under a mining lease (other than those imposed under certain Restricted Areas). However, you must justify the area and shape when you make your application.

#### Question 3.7

State the general locality of the application, e.g. 15km SE of Mount lsa.

#### Question 3.8

Insert the name of the Mining Lease.

#### Question 3.9

Insert the details of the Local Government. This refers to either the City or Shire Council responsible for the local government area(s) in which the land is situated.

#### Question 3.10

Specify which minerals are sought and/or the purpose for the mining lease. Do not use symbols. Do not include minerals that are not specified in the pre-requisite tenure.

Please Note: the Government's policy is that it will not grant mining tenements for the purpose of mining uranium in Queensland, nor will it permit the treatment or processing of uranium within the State.

Provide detailed reasons the term applied for.

| 3.4  | The expansion of the Goonyella-Riversideopen-cut and the Broadmeadow longwallunderground mines into the 'Red Hill' area have exploitable coal reserves beyond the term applied for.                      |
|------|--|
| Size | of area applied for 3.5 8,841.9 ha   |
| Prov | ide detailed reasons for the area and shape of the land applied for.   |
| 3.6  | Area applied for covers EPC 554, MDL 307 & MDL 358 to allow for the future down-dip expansion of the Goonyella-Riverside open-cut and Broadmeadow longwall underground mines that originate from ML1763. |
| Wha  | t is the general locality of this application?   |
| 3.7  | 30km NNW of Moranbah   |
| Wha  | t is the name of the Mining Lease? (if any)  |
| 3.8  | Red Hill   |
| Wha  | t is the local government area(s) in which the land applied for is situated?   |
| 3.9  | Isaac Regional Council   |
| Spec | cify the minerals and/or purpose for which this mining lease is sought?  |
| 3.10 | Coal / opencut & underground longwall mining and ancillary infrastructure  |
|      | e application solely for infrastructure facilities associated with mining? (e.g. kshops, administration buildings)   |
| 3.11 | ☐ YES ⊠ NO   |
| 4.   | RESTRICTED LAND  |
|      | there any permanent buildings or relevant features within the boundaries of the applied for or within the prescribed distances laterally of the boundaries?  |
| 4.1  | YES (go to Q 4.2) NO (go to Q 5.1)   |
| Wha  | at are those permanent buildings or relevant fixtures?   |
| 4.2  | 'Riverside' homestead, buildings, earth dams   |

NOTE: Coal mining leases are subject to additional provisions imposed under Part 7AA of the Mineral Resources Act 1989.

#### Question 3.11

Mining leases may be granted for purposes other than mining of minerals (i.e. for the purposes of carrying out activities associated with mining such as plant site, camp or tailings dam).

#### **Question 4**

The Mineral Resources Act 1989 prescribes certain types of land as "restricted land". This land is only available if the owner of the land where the relevant permanent building (Category A), or feature (Category B) is situated, consents in writing to your application. If consents are not lodged, such areas will automatically be excluded from the surface area of your mining lease.

Restricted Land (category A)
Means land within 100m laterally of a
permanent building used —

- (a) mainly as accommodation or for business purposes; or
- (b) for community, sporting or recreational purposes or as a place of worship.

Restricted Land (category B)
Means land within 50m laterally of

Means land within 50m laterally of any of the following features-

- (a) a principal stockyard;
- (b) a bore or artesian well;
- (c) a dam;
- (d) another artificial water storage connected to a water supply; or
- (e) a cemetery or burial place.

#### Question 4.2

Specify the improvements to the land which is being applied in the mining lease. The types of improvements and prescribed distances are defined in the *Mineral Resources Act 1989*.

### **Question 5.1**

Indicate whether the mining lease is over land that is a reserve as defined in the Schedule - Dictionary of the *Mineral Resources Act 1989*.

#### **Question 5.2**

If you are unable to obtain the written views of the owner of the reserve despite efforts to do so, the Land Court of Queensland has the power to make a recommendation to the Minister as to whether the Governor in Council should consent to the grant of the mining lease over the surface of the reserve subject of certain conditions.

#### Question 5.3

Specify what attempts have been made to obtain consent.

| Do you have the written consent of the owner(s) of the land containing those        |    |
|---|----|
| permanent buildings or relevant fixtures to the land being applied for in the minir | ոջ |
| lease?  |    |

| ı |     |   |                   |             |                |  |
|---|-----|---|-------------------|-------------|----------------|--|
|   | 4.3 |   | YES (attach copy) | $\boxtimes$ | NO (see below) |  |
|   | L   | l |                   |             |                |  |

Please note: Consent must be lodged with the Mining Registrar prior to close of objections.

# 5. RESERVE LAND

Is the application over land the surface of a reserve?

| 5.1  | YES (go to Q 5.2)                                  | NO (go to Q 6.1) |
|------|--|------------------|
| Do y | ou have written consent of the owner(s) of the res | serve?           |
| 5.2  | YES (go to Q 6.1)                                  | NO (go to Q 5.3) |

If yes - please attach a copy of consent.

If NO, what action has been taken to obtain such written consent?

The applicants are seeking a compensation/consent agreement with the Isaac Regional Council for all the Council controlled/managed roads within the bounds of the mining lease application.

Please note: Consent must be lodged with the Mining Registrar prior to close of objections.

#### 6. BACKGROUND LAND TENURE DETAILS

Describe the land parcels that are the subject of the application for mining lease:

| Lot Number    | 6.1 | 4          |                                  | Plan Number         | 6.2    | SP199176        |  |  |
|---------------|-----|------------|----------------------------------|---------------------|--------|-----------------|--|--|
| Land Tenure T | уре | 6.3        | Freehold                         |                     |        |                 |  |  |
| Current Usage | 6.4 | Co         | pal mining                       |                     |        |                 |  |  |
| Owner's Name  | 6.4 | <b>.</b> I | abody Energy C<br>nited          | oal Australia Pty L | imited | and Mitterb Pty |  |  |
| Owner's Addre | ss  | 6.6        | GPO Box 164<br>BRISBANE QLD 4001 |                     |        |                 |  |  |
| Lot Number    | 6.1 | 13         |                                  | Plan Number         | 6.2    | RP852571        |  |  |
| Land Tenure T | уре | 6.3        | Freehold                         |                     |        |                 |  |  |
| Current Usage | 6.4 | 4 Ur       | known                            |                     |        |                 |  |  |
| Owner's Name  | 6.  | 5 RA       | AG Australia Coa                 | al Pty Limited & Th | iess N | IG Pty Limited  |  |  |
| Owner's Addre | ess | 6.6        | GPO Box 164<br>BRISBANE QLD 4001 |                     |        |                 |  |  |

#### Question 6

Please provide a description of all parcels of land the whole or part of which are covered by your application. It is necessary to provide the landowner's name and address for each parcel of land. You can obtain this information from the Department of Natural Resources and Water Service Centre.

You are also required to provide details of which parcels of land are within the boundaries of the surface area and access being applied for.

Refer to Schedule - Dictionary in the Mineral Resources Act 1989 for the definition of an 'owner'

If insufficient space please attach list.

#### **Questions 6.1 & 6.2**

Specify the Lot Number and Registered Plan Number of land over which the lease is required.

#### Question 6.3

Insert land tenure type, e.g. Freehold, special lease, pastoral holding etc.

#### Question 6.4

What is the land currently used for?

#### **Questions 6.5 & 6.6**

Enter the Name and Address of the owner of the land.

| Lot Number  | 6.1                            | 3    | 3 Plan Number 6.2 SP199176 |               |     |                                  |  |  |
|---|--------------------------------|------|----------------------------|---------------|-----|----------------------------------|--|--|
| Land Tenure T   | уре                            | 6.3  | Freehold                   |               |     |                                  |  |  |
| Current Usage   | 6.4                            | Gr   | azing                      |               |     |                                  |  |  |
| Owner's Name  | 6.8                            | 5 Sh | aw, G.C.                   |               |     |                                  |  |  |
| Owner's Address  6.6   'Burton Downs' Station via.  NEBO QLD 4742                                   |                                |      |                            |               |     |                                  |  |  |
| Lot Number  | 6.1                            | Refe | r Attachment<br>'D'        | Plan Number   | 6.2 | Refer<br>Attachment 'C'<br>& 'D' |  |  |
| Land Tenure T   | уре                            | 6.3  | Refer Attachme             | ent 'C' & 'D' |     |                                  |  |  |
| Current Usage   | 6.4                            | Re   | efer Attachment '          | C' & 'D'      |     |                                  |  |  |
| Owner's Name  | 6.4                            | Re   | efer Attachment '          | C' & 'D'      |     |                                  |  |  |
| Owner's Address 6.6 Refer Attachment 'C' & 'D'  |                                |      |                            |               |     |                                  |  |  |
| Describe the land parcels over which <u>access</u> to the application for mining lease is required: |                                |      |                            |               |     |                                  |  |  |
| Lot Number  | Lot Number 6.1 Plan Number 6.2 |      |                            |               |     |                                  |  |  |

Land Tenure Type 6.3 **Current Usage** 6.4 Owner's Name 6.5 Owner's Address 6.6 Plan Number 6.2 Lot Number 6.1 Land Tenure Type 6.3 Current Usage 6.4 6.5 Owner's Name Owner's Address 6.6

#### **Question 7.1**

If the applicant is not the owner of the land over which the surface of the application is made, then compensation must be entered into prior to grant either by written agreement or determined by the Land Court of Queensland of Queensland. Access land is also subject to the compensation requirements of the Act.

Any compensation agreement must be signed by all parties, stamped by the Office of State Revenue and filed with the Mining Registrar.

#### Question 7.2

Compensation is not required if the background land tenure is "Unallocated State Land" or is owned by the applicant. If the applicant is the owner, proof of ownership is required to be lodged with the application.

#### **Question 8.1**

Fully describe the reference/start point of the land so that it can be accurately located. Either by a survey mark or other fixed and well defined point.

Preferably a GPS point.

GPS Points must be in latitude and longitude on GDA94 Datum or MGA94 (Easting, Northing, Zone)

#### **Question 8.2**

Indicate which corner the datum post is located, e.g. NW corner.

#### **Question 8.3**

Enter description of the reference start point. In describing the reference point, all bearings are to be magnetic. If there is insufficient space, please attach a list.

#### **Question 8.4**

Enter the compass bearing taken along the centreline of the reference/start point.

#### **Question 8.5**

Enter the distance, in metres, from the reference/start point on the compass bearing.

#### **Question 8.6**

The posts used to mark out the mining lease must have the applicant's initials along with the date of marking out. Indicate the initials and date marked on each post (Refer to section 241 of the Mineral Resources Act 1989).

### 7. COMPENSATION AGREEMENT DETAILS

Is a compensation agreement required?

|             |              |        |                         |         |      | ·                    |        | · .                         |         |
|-------------|--------------|--------|-------------------------|---------|------|----------------------|--------|-----------------------------|---------|
| 7.1         |              |        | YES (go to              | Q 8.1   | )    |                      | IO (gc | to Q 7.2)                   |         |
| Why         | is a comper  | nsatio | n agreement not         | require | ed?  | )                    |        |                             |         |
| 7.2         |              |        |                         |         |      |                      |        |                             |         |
| L           |              |        |                         |         |      |                      |        |                             |         |
|             |              |        |                         |         |      |                      |        |                             |         |
| 8.          | LOCATIO      | N D    | ESCRIPTION              |         |      |                      |        |                             |         |
| Desc        |              |        | of the Reference/       | Start F | Poir | nt of the la         | ınd ap | plied for.                  |         |
| 8.1         | Refer Atta   | chme   | nt 'E'                  |         |      |                      |        |                             |         |
|             | -            |        |                         |         |      |                      |        |                             |         |
|             |              |        |                         |         |      |                      |        |                             |         |
| In w        | hich corner  | of the | lease is the Datu       | m Pos   | t lo | cated?               |        |                             |         |
| 8.2         | Refer Atta   | chme   | nt 'E'                  |         |      |                      |        |                             |         |
| Des         | cribe the co | nnecti | on <b>from</b> the Refe | rence/  | /Sta | art Point <b>t</b> o | the I  | Datum Post                  | •       |
| Com<br>poin | _            | m the  | e reference start       | 8       | .3   | Refer At             | tachm  | ent 'E'                     |         |
| at a        | bearing of   | 8.4    | Refer<br>Attachment 'E' | for a   | dis  | tance of             | 8.5    | Refer<br>Attachm<br>ent 'E' | metres, |
| at a        | bearing of   | 8.4    |                         | for a   | dis  | tance of             | 8.5    |                             | metres, |
| at a        | bearing of   | 8.4    |                         | for a   | dis  | tance of             | 8.5    |                             | metres, |
| at a        | bearing of   | 8.4    |                         | for a   | dis  | stance of            | 8.5    |                             | metres, |
| at a        | bearing of   | 8.4    |                         | for a   | dis  | stance of            | 8.5    |                             | metres, |
| at a        | bearing of   | 8.4    |                         | for a   | dis  | stance of            | 8.5    |                             | metres, |
| at a        | bearing of   | 8.4    |                         | for a   | dis  | stance of            | 8.5    |                             | metres, |
| to th       | he Datum Po  | ost.   |                         |         |      |                      |        |                             |         |

What are the markings on all the posts? (Initials and surname of one applicant or

company initials and Date)

8.6

BHPC 14 / 12 / 2009

#### **Question 9**

You must describe the boundaries of the mining lease by accurately measured distances and compass bearings. All bearings are to be magnetic and clockwise and the description should indicate any abuttals, for example, a bearing of 90° 00' for a distance of 100 metres to and abutting the western boundary of ML 70045.

You must also include a sketch map, or other graphic representation acceptable to the Mining Registrar setting out the boundaries of the land being applied for and the land required as access. This map should also show any mining claims, mineral development licences, or mining leases (or applications for the grant of one of these) within the boundaries of the land being applied for

#### **Question 9.1**

Enter the compass bearing taken.

#### **Question 9.2**

Enter the distance, in metres, to the next post.

#### **Question 9.3**

Enter description, e.g. North West Corner... etc.

# Questions 10.1 & 10.2

If there is existing mining tenure (or prior application for grant of mining tenure) wholly within this application, or if there is an area that you do not wish your application to cover you are required to complete Question 11.2.

# 9. EXTERNAL BOUNDARY DESCRIPTION

'E'

Commencing from the datum post:

at a bearing of

Describe the external boundaries of the land applied for in this application.

for a distance of

9.2

Refer Attach

'E' m,

Refer Attach

| to 9.3                          |           |                 |             |            |            |          |           | thence    |
|---------------------------------|-----------|-----------------|-------------|------------|------------|----------|-----------|-----------|
| at a bearing o                  | 9.1       |                 |             | for a dis  | tance of   | 9.2      |           | m,        |
| to 9.3                          |           |                 |             |            |            |          |           | thence    |
| at a bearing o                  | 9.1       |                 |             | for a dis  | tance of   | 9.2      |           | m,        |
| to 9.3                          |           |                 |             |            |            |          |           | thence    |
| at a bearing o                  | 9.1       |                 |             | for a dis  | tance of   | 9.2      |           | m,        |
| to 9.3                          |           |                 |             |            |            |          |           | thence    |
| at a bearing o                  | 9.1       |                 |             | for a dis  | tance of   | 9.2      |           | m,        |
| to 9.3                          |           |                 |             |            |            |          |           | thence    |
| at a bearing o                  | 9.1       |                 |             | for a dis  | tance of   | 9.2      |           | m,        |
| to 9.3                          |           |                 |             |            |            |          |           | thence    |
| at a bearing o                  | f 9.1     |                 |             | for a dis  | tance of   | 9.2      |           | m,        |
| to 9.3                          |           |                 |             |            |            |          |           | thence    |
| at a bearing o                  | f 9.1     |                 |             | for a dis  | tance of   | 9.2      |           | m,        |
| back to the po                  | int of co | ommenceme       | nt.         |            |            |          |           |           |
| 10. INTER                       | NAL B     | OUNDARY         | CONN        | IECTIO     | N AND I    | DESC     | RIPTIC    | N         |
| Is there an ex<br>wholly within |           |                 | (or prior a | applicatio | n for gran | t of a r | mining te | nure)     |
| 10.1                            |           | YES             | (go to Q 1  | 0.2)       | NO (       | go to G  | (11)      |           |
| Provide the ter                 | ure det   | ails of existin | g mining    | tenure:    |            | -        |           |           |
| 10.2                            |           |                 | Tio         | ck         | Numbe      | er(s)    | Expir     | y Date(s) |
| Mining Claim                    |           |                 |             |            |            |          | /         | 1         |
| Mining Lease                    |           |                 |             | $\Box$     |            |          | 1         | 1         |
| Mineral Deve                    | lopmen    | t Licence(s)    | Mineral     | Coal       |            |          | /         | 1         |
|                                 |           |                 |             |            |            |          |           |           |

If part - what area is required?

11.3

# GUIDE FOR APPLICANTS

#### **Questions 10.3 to 10.6**

If there is a mining claim, mineral development licence or mining lease or an application for one of these tenements already within the area you are applying for, then the datum post or commencement post of the mining claim, mineral development licence or mining lease (or applications) must be related to the commencement point of your mining lease application by accurately measured distances and compass bearings.

The Mining Registrar may accept alternative methods instead of measured distances and bearings where these are more accurate.

All bearings are to be magnetic and the description should indicate any abuttals. For example, "at a bearing of 90° 00' for a distance of 100 metres to the...".

Please attach a separate list if insufficient space

## Question 10.7 to 10.10

All bearings are to be magnetic and clockwise and the description should indicate any abuttals, for example, "at a bearing of 90° 00' for a distance of 100 metres to the western boundary of ML 70045".

Please attach separate list if insufficient space.

#### **Questions 11.1 to 11.3**

Indicate if surface area is required, if so, state reasons why surface area is required and whether surface area is applied for over whole or part of the mining lease.

| Describe the connection from the Commencement Point of this application to the |
|--|
| Datum Post/commencement point of the interior tenure.                          |

|                  | nmencement poin      |              | erior tenure.        |         |                     |
|------------------|----------------------|--------------|----------------------|---------|---------------------|
| From the Comm    | nencement Point      | 10.3         |                      |         | of this application |
| at a bearing of  | 10.4                 |              | for a distance of    | 10.5    | 5 m,                |
| to 10.6          |                      |              |                      |         | thence              |
| at a bearing of  | 10.4                 | -            | for a distance of    | 10.5    | 5 m,                |
| to 10.6          |                      |              |                      |         | thence              |
| at a bearing of  | 10.4                 |              | for a distance of    | 10.5    | 5 m,                |
| to 10.6          |                      |              |                      |         | thence              |
| at a bearing of  | 10.4                 |              | for a distance of    | 10.     | 5 m,                |
| to the Datum Po  | ost/Commenceme       | ent Point of | the interior tenur   | e.      |                     |
| Describe the ext | ernal boundaries     | of the inter | ior tenure referre   | d to al | oove.               |
| From the Datum   | n Post / Commend     | cement Po    | int in the           |         |                     |
| 10.7             |                      |              | cor                  | ner of  | the interior tenure |
| at a bearing of  | 10.8                 |              | for a distance of    | 10.     | 9 m,                |
| to 10.10         |                      |              |                      |         | thence              |
| at a bearing of  | 10.8                 |              | for a distance o     | f 10.   | 9 m,                |
| to 10.10         |                      |              |                      |         | thence              |
| at a bearing of  | 10.8                 |              | for a distance o     | f 10.   | 9 m,                |
| to 10.10         |                      |              |                      |         | thence              |
| at a bearing of  | 10.8                 |              | for a distance o     | f 10.   | 9 m,                |
| back to the Dat  | tum Post/Commer      | ncement P    | oint of the interior | r tenur | e.                  |
| 11. SURFA        | CE AREA CON          | NECTIC       | ON AND DESC          | RIP     | ΓΙΟΝ                |
| 11.1             | Whole (go to Q 11.2) |              | Part (go to Q 11.2)  |         | Nil (go to Q 11.12) |
| Why is surface   | area required?       |              |                      |         |                     |
|                  | r the Broadmeado     | w underar    | ound longwall lav    | out fro | <br>om ML 1763/SA4  |
| 10 cover         | THE BIOAGINEGGO      | W anabigi    | ound tong true tay   |         |                     |
|                  |                      |              |                      |         |                     |
|                  |                      |              |                      |         |                     |
| Whole (go to Q   | 12) Part (go         | to Q 11.3)   |                      |         |                     |

(go to Q 11.4)

4,726.6 ha

# Questions 11.4 to 11.7 All bearings are to be magnetic.

Please attach separate list if insufficient space.

#### Question 11.8 to 11.11

It is not necessary to mark out the boundary of the surface area if part only of the surface is going to be included in your application. However, the boundary of the surface area must be described by measuring the distance on the ground and by taking compass bearings. The description must be related to a boundary post by accurately measured distances and compass bearings.

All bearings are to be magnetic and distances are to be in metres.

Please attach a separate list if insufficient space.

Describe the connection from a Datum Post of this application to the initial corner of the surface area.

| Cor  | nmen    | cing fro | om the  | Datum Post located  | at  | 11.4    | Ref    | fer Atta | ach 'E'                |
|------|---------|----------|---------|---------------------|-----|---------|--------|----------|------------------------|
| at a | beari   | ng of    | 11.5    | Refer Attach<br>'E' | for | a dista | nce of | 11.6     | Refer Attach<br>'E' m, |
| to   | 11.7    | Re       | efer At | tach 'E'            |     |         |        |          | thence                 |
| at a | beari   | ng of    | 11.5    |                     | for | a dista | nce of | 11.6     | m,                     |
| to   | 11.7    |          |         |                     |     |         |        |          | thence                 |
| at a | a beari | ng of    | 11.5    |                     | for | a dista | nce of | 11.6     | m,                     |
| to   | 11.7    |          |         |                     |     |         |        |          | thence                 |
| at a | a beari | ng of    | 11.5    |                     | for | a dista | nce of | 11.6     | m,                     |

to the initial corner of the surface area.

Describe the Surface Area of the land being applied for:

| From the initial corner of the surface area | 11.8 Refer Attach 'E'   |                        |
|---|-------------------------|------------------------|
| at a bearing of 11.9 Refer Attach           | for a distance of 11.10 | Refer Attach<br>'E' m, |
| to 11.11 Refer Attach 'E'                   |                         | thence                 |
| at a bearing of 11.9                        | for a distance of 11.10 | m,                     |
| to 11.11                                    |                         | thence                 |
| at a bearing of 11.9                        | for a distance of 11.10 | m,                     |
| to 11.11                                    |                         | thence                 |
| at a bearing of 11.9                        | for a distance of 11.10 | m,                     |
| to 11.11                                    |                         | thence                 |
| at a bearing of 11.9                        | for a distance of 11.10 | m,                     |
| to 11.11                                    |                         | thence                 |
| at a bearing of 11.9                        | for a distance of 11.10 | m,                     |

back to the point of commencement.

# Question 11.12

If no surface area is required to gain access to the area applied for in this application, provide details of your adjoining mining lease(s) that will enable you to gain access to the proposed area.

| 11.12 | If no surface area is required, give details of the adjoining granted mining lease(s) held by you that will enable you to gain access to the area applied for in this application. |                |  |  |  |  |
|-------|--|----------------|--|--|--|--|
| Min   | ing Lease Number(s)  | Holder Name(s) |  |  |  |  |
|       |  |                |  |  |  |  |
|       |  |                |  |  |  |  |
|       |  |                |  |  |  |  |
|       |  |                |  |  |  |  |

## Question 12.1

If you answered YES, complete Question 12.2.
If you answered NO, go to Question 12.3.

#### Question 12.2

Upon answering Question 12.2, go to Question 13.

#### Question 12.3

Insert the width of the access required in metres.

#### Question 12.4

Insert the description of the start point, e.g. At a point on the Mt Mulligan Road 2.15km NE of the Sandy Creek crossing at coordinates......

#### Question 12.5

Insert the description of the end point, e.g. The Southern boundary of the mining lease.

#### **Question 12.6**

Enter the compass bearings taken along the centreline of the access.

## Question 12.7

Enter the distance, in metres, of the access route on the compass bearing.

# 12. ACCESS LAND DETAILS

Is access to this mining lease via a dedicated road that is within or abutting the mining lease area?

|       | ig icase area:                            |                   |           |                   |   |  |
|-------|---|-------------------|-----------|-------------------|---|--|
| 12.1  |   | YES (go to Q 12.2 | )         | NO (go to Q 12.3) | , |  |
| Wha   | t is the description of the               | he dedicated road | to be use | d for access?     |   |  |
| 12.2  | Red Hill Road (Isaac Regional Council)    |                   |           |                   |   |  |
|       |   |                   |           |                   |   |  |
|       |   |                   |           |                   |   |  |
|       |   |                   |           |                   |   |  |
|       |   |                   |           |                   |   |  |
| Wha   | t is the description of t                 | he access?        |           |                   |   |  |
| Widt  | h of Access required                      | 12.3              | m         | etres             |   |  |
| Wha   | t is the description of t                 | he start point?   |           |                   |   |  |
| 12.4  |   |                   |           |                   |   |  |
|       |   |                   |           |                   |   |  |
| \//bo | t is the description of t                 | the end point?    |           |                   |   |  |
| VVIIA | What is the description of the end point? |                   |           |                   |   |  |
| 12.5  |   |                   |           |                   |   |  |
|       |   |                   |           |                   |   |  |
|       |   |                   |           |                   |   |  |

Commencing from the start point, thence along the centreline at a bearing of

| Commencing | i nom the start point, thence | along ti | le certi cirre a | a bearing or           |
|------------|-------------------------------|----------|------------------|------------------------|
| 12.6       | for a distance of             | 12.7     | m,               | thence at a bearing of |
| 12.6       | for a distance of             | 12.7     | m,               | thence at a bearing of |
| 12.6       | for a distance of             | 12.7     | m,               | thence at a bearing of |
| 12.6       | for a distance of             | 12.7     | m,               | thence at a bearing of |
| 12.6       | for a distance of             | 12.7     | m,               | thence at a bearing of |
| 12.6       | for a distance of             | 12.7     | m,               | thence at a bearing of |
| 12.6       | for a distance of             | 12.7     | m,               | thence at a bearing of |
| 12.6       | for a distance of             | 12.7     | m,               | thence at a bearing of |
| 12.6       | for a distance of             | 12.7     | m,               | thence at a bearing of |
| 12.6       | for a distance of             | 12.7     | m,               | to the end point.      |

#### **Question 13**

Compliance with the native title provisions of the Commonwealth Native Title Act 1993 is not necessary on land where native title is taken to have been extinguished (i.e. 'exclusive' land tenures).

However, if you wish to include in your application land that may be subject to native title (i.e. 'non-exclusive' land tenures), you must comply with the relevant native title procedure irrespective as to whether or not a native title claim has been lodged over the area.

#### Question 14.1

Enter the name of place where the application was signed, the day of the month, the month and the year when the form is signed.

### **Question 14.2**

Insert full name of the applicant(s).

#### **Question 14.3**

Signature of applicant(s).

#### **Question 14.4**

Insert full name of Witness.

#### **Question 14.5**

Signature of Witness.

# Execution of Documents by an Agent

If an agent or the holder of a power of attorney is signing a document, required to be lodged by an Act, on behalf of another, the agent or holder of the power of attorney must produce current, written evidence of their authority to act at the time of lodgement.

All of the holders of the tenure MUST execute the appointment of agent or the power of attorney for the appointment or power of attorney to be effective. A company signing an appointment of agent or power of attorney must do so in accordance with the corporation law and/or the articles of association of the company.

### 13. NATIVE TITLE

Do you believe that the application area (including any access land) is over land tenures that may be subject to Native Title?

| 13.1              |   | YES (go to Q 13.2)                            |                        | NO (go to Q 14)                                 |
|-------------------|---|---|------------------------|---|
| f the I<br>applie | and applied for is<br>d for subject to ar | over land tenures when<br>Indigenous Land Use | e native t<br>Agreemer | itle may still exist, is the land<br>nt (ILUA)? |
| 13.2              |   | YES   | $\boxtimes$            | NO  |

# 14. SIGNATURES

#### IWe:

- solemnly sincerely and truly declare that the information provided in this form is true and correct.
- understand that any false or misleading information may attract a maximum penalty of 200 penalty points.

| 14.1 | Signed at <b>BRISBANE</b> this    | day of <b>DECEMBE</b> F | R , 20 <b>09</b>        |
|------|-----------------------------------|-------------------------|-------------------------|
| 14.2 | Refer Attachment 'N'              | 14.3                    |                         |
|      |                                   |                         |                         |
| 14.2 |                                   | 14.3                    |                         |
|      |                                   |                         |                         |
| 14.2 |                                   | 14.3                    |                         |
|      |                                   |                         |                         |
| l    |                                   |                         |                         |
| 14.2 |                                   | 14.3                    |                         |
| -    |                                   |                         |                         |
| •    | Full name and title of Applicant( | s) Si                   | gnature of Applicant(s) |
| 14.4 |                                   | 14.5                    |                         |

Full name of Witness

Signature of Witness

#### Question 15.1

Tick the appropriate boxes to indicate compliance.

#### Question 15.2

Tick the appropriate boxes to indicate compliance.

An annual fee must accompany application for Level 1 or Level 2 mining projects. Level 2 annual fee is \$500. Refer to the EPA's Website <a href="https://www.epa.qld.gov.au">www.epa.qld.gov.au</a> for Level 1 annual fee amounts.

#### **Question 15.3**

If the application is for the purpose of mining for coal or oil shale or a specific purpose (coal or oil shale), you must ensure the additional accompaniments are lodged with the application.

You must determine whether any part of the application area of your Mining Lease is within the tenure area of a pre-existing petroleum lease or authority to prospect.

Refer to section 7AA of the *Mineral Resources Act 1989*. If so, separate applications may need to be lodged.

Mining lease (coal) means a mining lease for coal, whether or not the lease specifies any other mineral to be mined, and whether or not the lease is for any additional purpose.

Mining lease (oil shale) means a mining lease for oil shale, whether or not the lease specifies any other mineral to be mined, and whether or not the lease is for any additional purpose.

Specific purpose mining lease (coal or oil shale) means a mining lease, other than a mining lease (coal or oil shale), granted under section 234(1)(b), if the purposes for which it is granted include a purpose that is associated with, arises from or promotes the activity of coal or oil shale mining.

Specific purpose mining lease (oil shale) means a mining lease, other than a mining lease (oil shale), granted under section 234(1)(b), if the purposes for which it is granted include a purpose that is associated with, arises from or promotes the activity of oil shale mining.

Departmental Guidelines for initial and later development plans are available at <a href="www.dme.qld.gov.au/mines/legislation/guidelines.html">www.dme.qld.gov.au/mines/legislation/guidelines.html</a>

### 15. ACCOMPANIMENTS

15.1 The following must accompany this form:

|         |                     | · · · · · · · · · · · · · · · · · · ·  |             |
|---------|---------------------|--|-------------|
| •       | A state             | ement.   | Tick        |
| •       | O                   | Outlining the mining program proposed, outlining its method of operation, and providing an indication of when operations are expected to start; or   | $\boxtimes$ |
|         | 0                   | If a mining program is not proposed, outline the use proposed for the land and provide an indication of when the proposed use is to start; and   | or          |
| ар      | plication           | above information is not required if, under part 7AA, your includes a proposed development plan that complies with the opment plan requirements)   |             |
|         | 0                   | Of proposals for infrastructure requirements necessary to enable the mining program to proceed, or additional activities to be carried on to work out the infrastructure requirements; and |             |
|         | 0                   | Specifying the estimated human, technical and financial resources proposed to be committed for the term of the lease.  |             |
| •       |                     | ement detailing the applicant's financial and technical ces however separate from the statements mentioned   | $\boxtimes$ |
| •       | Sketch              | map(s) or other graphic representation setting out:  |             |
|         | 0                   | the boundaries of the land the subject of this application;  |             |
|         | 0                   | proposed surface area;   |             |
|         | 0                   | location of datum post and start/reference point;  | $\boxtimes$ |
|         | 0                   | the proposed access; and   |             |
|         | 0                   | any Mining Claim, Mineral Development Licence or Mining Lease (or application for grant of same) wholly within the land sought.  |             |
| •       | Proof o             | of identity of the Applicant(s)  | $\boxtimes$ |
| •       | The pr              | escribed application fee   | $\boxtimes$ |
| 5.2 Env | ironme              | ntal Protection Agency requirements:   |             |
| •       | Comple<br>Activitie | eted Application for an Environmental Authority (Mining es)  |             |
| •       | Prescr              | ibed application fee and annual fee  | $\boxtimes$ |
|         | l or Oil<br>animer  | Shale applications require the following additional ats:   |             |
| •       | A prop              | posed <b>development plan</b> which complies with the initial opment plan requirements (sections 318DT and 318DV) ne requirements of either A, B, C or D below.                            |             |
| •       | Presc               | ribed development plan fee   | $\boxtimes$ |

| A. | If the application is within an area of an authority to prospect for petroleum and is being made jointly with, or with the consent of the authority to prospect holder, the following must be lodged:            |             |
|----|--|-------------|
|    | <ul> <li>A Coal Seam Gas (CSG) Statement;</li> </ul>   |             |
|    | <ul> <li>Other information that addresses the CSG assessment criteria; and</li> </ul>  |             |
|    | Written consent (if applicable) or   |             |
| В. | If the application is within an area of an authority to prospect for petroleum and is being made other than jointly with, or with the consent of the authority to prospect holder, the following must be lodged: |             |
|    | A Coal Seam Gas (CSG) Statement;   | $\boxtimes$ |
|    | <ul> <li>Other information that addresses the CSG assessment criteria; and</li> </ul>  | $\boxtimes$ |
|    | Written consent (if applicable) or   |             |
| C. | If the application is within an area of a petroleum lease and is being made other than jointly with, or with the consent of the lease holder, the following must be lodged:                                      | $\boxtimes$ |
|    | A Coal Seam Gas (CSG) Statement or   |             |
| D. | If the application is within an area of a petroleum lease and is being made jointly with the petroleum leaseholder, the following must be lodged:  |             |
|    | <ul> <li>A Coal Seam Gas (CSG) Statement.</li> </ul>   | <del></del> |

## 16. PRIVACY STATEMENT

The Department of Mines and Energy is collecting the information on this form to process your application for a mining lease. This is required by section 245 of the *Mineral Resources Act 1989* (the Act).

Information collected on this form may be provided to other Queensland Government Agencies to assist in the processing of applications, where such disclosure is necessary for the effective management of the mineral resources and industry in Queensland. These agencies may include the Environmental Protection Agency, the Department of Primary Industries and Fisheries and the Department of Natural Resources and Water.

For more information on Information Privacy, please contact the Privacy Contact Officer for the Department of Mines and Energy on (07) 324 73239.



# **ATTACHMENTS**

MINING LEASE APPLICATION Including SURFACE RIGHTS (part)

"RED HILL"

DIT DIMION MINSUPSIN AMARICE

| ATTACHMENT | DESCRIPTION   |
|------------|---|
| Α          | Additional list of applicants.  |
| В          | Pre-requisite tenure.   |
| С          | Native Title.   |
| D          | Background land tenure.   |
| Е          | Location description and external boundary description.   |
| F          | Sketch map(s) or other graphic representation acceptable to the Mining Registrar setting out:   |
| G          | Restricted Zones - map  |
| Н          | Accompaniments contents list.   |
|            | Completed application for an environmental authority (mining activities).   |
| J          | Proposals for infrastructure requirements necessary to enable the mining program to proceed, or additional activities to be carried on to work out the infrastructure requirements. |
| К          | A statement, separate from the above, detailing the applicant's financial and technical resources.  |
| L          | Proof of identity of the applicants.  |
| M          | Prescribed application fee.   |
| N          | Signatures and endorsements.  |

NB: Refer IDP for details of statement as required below.

### A statement:

Outlining the mining program proposed, outlining its method of operation, and providing an indication of when operations are expected to start or, if a mining program is not proposed, outlining the use proposed for the land and providing an indication of when the proposed use is to start. (NB. Not required if your application is for coal or oil shale as this information is to be included in the initial Development Plan for the lease); and



# ATTACHMENT 'A'

# MINING LEASE WITH SURFACE RIGHTS APPLICATION "RED HILL"

# **APPLICANT'S DETAILS**

Central Queensland Coal Associates (C.Q.C.A.) Joint Venture Participants and Percentage Interests

| COMPANY NAME                            | ACN NO      | PERCENTAGE (%) |  |
|---|-------------|----------------|--|
| BHP BILLITON GROUP OF COMPANIES         |             |                |  |
| BHP Coal Pty Ltd (principal applicant)  | 010 595 721 | 40.75          |  |
| Umal Consolidated Pty Ltd               | 000 767 386 | 0.75           |  |
| BHP Queensland Coal Investments Pty Ltd | 098 876 825 | 8.50           |  |
| Percentage Sub Total                    |             | 50.00          |  |
| MITSUBISHI CORP GROUP OF COMPANIES      |             |                |  |
| Mitsubishi Development Pty Ltd          | 009 779 873 | 15.53          |  |
| QCT Investment Pty Ltd                  | 010 487 831 | 12.00          |  |
| QCT Mining Pty Ltd                      | 010 487 840 | 15.78          |  |
| QCT Resources Pty Limited               | 010 808 705 | 6.69           |  |
| Percentage Sub Total                    |             | 50.00          |  |
| TOTAL PERCENTAGE                        |             | 100.00         |  |



# ATTACHMENT 'B'

# MINING LEASE WITH SURFACE RIGHTS APPLICATION "RED HILL"

# 2. PRE-REQUISITE TENURE DETAILS

| District Prospecting Permit | 73439 |
|-----------------------------|-------|
| Exploration Permit for Coal | 554   |
| Mineral Development Licence | 307   |
| Mineral Development Licence | 358   |